

CARL T.C. GUTIERREZ GOVERNOR OF GUAM

OCT 1 4 1997

Refer to Legislative Secretary

The Honorable Antonio R. Unpingco Speaker Twenty-Fourth Guam Legislature Guam Legislature Temporary Building 155 Hesler Street Agana, Guam 96910

Dear Speaker Unpingco:

Enclosed please find a copy of Bill No. 114 (COR), "AN ACT TO AUTHORIZE THE GOVERNOR TO EXCHANGE LOT NOS. 17 AND 18, BLOCK 24, NEW AGANA, GUAM, TO FRANCIS L. MOYLAN AND YUK LAN MOYLAN.", which was vetoed by the Governor and overridden by the Legislature on October 9, 1997. This legislation is now designated as Public Law No. 24-93.

Very truly yours,

Carl T. C. Gutierrez Governor of Guam

Attachment

cc: The Honorable Joanne M. S. Brown Legislative Secretary

00489		
	OFFICE OF THE LEGISLATIVE SECRETARY	Office of the Speaker
	ACKNOWLEDGMENT RECEIPT	ANTONIO R. UNPINGCO
	Received By	Date: 10/5 -7/
	Time 12:20pm	Rec'd by: Havacalan
	Date 10.15.97	PTIM NAME.

TWENTY-FOURTH GUAM LEGISLATURE 1997 (FIRST) Regular Session

CERTIFICATION OF PASSAGE OF AN ACT TO THE GOVERNOR

This is to certify that Bill No. 114 (COR), "AN ACT TO AUTHORIZE THE GOVERNOR TO EXCHANGE LOT NOS. 17 AND 18, BLOCK 24, NEW AGANA, GUAM, TO FRANCIS L. MOYLAN AND YUK LAN MOYLAN," returned to the Guam Legislature without approval of the Governor, was reconsidered by the Guam Legislature and after such reconsideration, the Guam Legislature did, on the 9th day of October, 1997, agree to pass said bill notwithstanding the objection of the Governor by a vote of fourteen (14) members.

ANTHONY C. BLAZ Acting Speaker

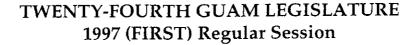
Attested **IOANNE M.S. BROWN**

Senator and Legislative Secretary

This Act was received by the Governor this <u>1444</u> day of <u>October</u>, 1997, at <u>8:15</u> o'clock <u>a</u>.M.

Assistant Staff Officer Governor's Office

Public Law No. 24-93



Bill No. 114 (COR)

As amended on the Floor.

Introduced by:

A. C. Lamorena, V Mark Forbes T. C. Ada F. B. Aguon, Jr. A.C.Blaz J. M.S. Brown Felix P. Camacho Francisco P. Camacho M. C. Charfauros E. J. Cruz W. B.S.M. Flores L. F. Kasperbauer C. A. Leon Guerrero L. Leon Guerrero V. C. Pangelinan J. C. Salas A. L.G. Santos F. E. Santos A. R. Unpingco J. Won Pat-Borja

AN ACT TO AUTHORIZE THE GOVERNOR TO EXCHANGE LOT NOS. 17 AND 18, BLOCK 24, NEW AGANA, GUAM, TO FRANCIS L. MOYLAN AND YUK LAN MOYLAN.

BE IT ENACTED BY THE PEOPLE OF THE TERRITORY OF GUAM:

Section 1. Legislative Findings. The Guam Legislature finds that
 Francis L. Moylan owned real property, formerly designated as Lot Numbers

602AG (137.26 sm), 604AG (365.12 sm), 616AG (100.11 sm), 624AG (127.17 1 sm), 734-1AG (39.00 sm), 559AG (389.00 sm) and 169AG (62.72 sm), Old 2 Agana, Guam, containing a total area of approximately 1,220.38 square 3 4 meters, which was condemned and taken by the government of Guam as part 5 of the Agana Fractional Lot Program in the 1960's, and most of the previously 6 condemned lots are now in the vicinity of Lot Numbers 17 and 18, Block 24, 7 New Agana, Guam, (the "New Lots"). Francis L. Moylan and Yuk Lan 8 Moylan resided on Lot No. 169AG, which is now part of Lot No. 17, Block 24, 9 New Agana, Guam, prior to it being condemned by the government of Guam. 10 The government of Guam did not give just compensation for these land 11 takings, and Francis L. Moylan and Yuk Lan Moylan have yet to accept any 12 compensation for the taking of their numerous properties. The Guam 13 Legislature further finds that these properties should either be returned, or 14just compensation given to the owners.

Section 2. Authorization. Francis L. Moylan and Yuk Lan Moylan are
hereby authorized to receive Lot Numbers 17 (526.11 sm) and 18 (526.11 sm),
Block 24, New Agana, Guam, containing a total area of approximately
1,052.22 square meters, as an exchange for their previously condemned Lot
Numbers 602AG, 604AG, 616AG, 624AG, 734-1AG, 559AG and 169AG Old
Agana, Guam.

00489 L Т U R E L E G I S Α н G М U

Office of the Speaker

Senator Antonio R. Unpingco Speaker 155 Hesler Street, Agana, Guam 96910 Phones : (671) **472- 3455 / 56 / 57 •** Fax : (671) **472-3400**

October 15, 1997

Clerk of the Leoislature

<u>Memorandum</u>

To: Legislative Secretary

From: Speaker

ACKNOV	1	€IPT
Receivee		
Time:	1:31 pm /	
Date:	10/15/97	

Subject: Transmittal of Public Laws

I am referring to you the following Public Laws transmitted to my office from the Governor:

- Public Law 24-94 "AN ACT TO AMEND §4108(c) OF CHAPTER 4 OF TITLE 4 OF THE GUAM CODE ANNOTATED, RELATIVE TO APPROVAL OF SICK LEAVE TO CARE FOR IMMEDIATE FAMILY MEMBERS."
- Public Law 24-93 "AN ACT TO AUTHORIZE THE GOVERNOR TO EXCHANGE LOT NOS. 17 AND 18, BLOCK 24, NEW AGANA, GUAM, TO FRANCIS L. MOYLAN AND YUK LAN MOYLAN."

Au
Antonio R. Unpingco
attachments (2)

crd

OFF	ICE OF THE LEGISLATIVE SECRETARY
	ACKNOWLEDGMENT RECEIPT
R	leceived By DXHS
Т	ime 12:20pm
Da	ate 10.15.97



CARL T.C. GUTIERREZ GOVERNOR OF GUAM

OCT 1 4 1997

The Honorable Antonio R. Unpingco Speaker Twenty-Fourth Guam Legislature Guam Legislature Temporary Building 155 Hesler Street Agana, Guam 96910

Dear Speaker Unpingco:

Enclosed please find a copy of Bill No. 114 (COR), "AN ACT TO AUTHORIZE THE GOVERNOR TO EXCHANGE LOT NOS. 17 AND 18, BLOCK 24, NEW AGANA, GUAM, TO FRANCIS L. MOYLAN AND YUK LAN MOYLAN.", which was vetoed by the Governor and overridden by the Legislature on October 9, 1997. This legislation is now designated as Public Law No. 24-93.

Very truly yours,

Carl T. C. Gutierrez Governor of Guam

Attachment

cc: The Honorable Joanne M. S. Brown Legislative Secretary

Office of the Speaker ANTONIO R. UNPIL **K**CO Date: 10 Marin 1103 HOW: instant seen

TWENTY-FOURTH GUAM LEGISLATURE 1997 (FIRST) Regular Session

CERTIFICATION OF PASSAGE OF AN ACT TO THE GOVERNOR

This is to certify that Bill No. 114 (COR), "AN ACT TO AUTHORIZE THE GOVERNOR TO EXCHANGE LOT NOS. 17 AND 18, BLOCK 24, NEW AGANA, GUAM, TO FRANCIS L. MOYLAN AND YUK LAN MOYLAN," returned to the Guam Legislature without approval of the Governor, was reconsidered by the Guam Legislature and after such reconsideration, the Guam Legislature did, on the 9th day of October, 1997, agree to pass said bill notwithstanding the objection of the Governor by a vote of fourteen (14) members.

ANTHONY C. BLAZ Acting Speaker

Attested **IOANNE M.S. BROWN**

Senator and Legislative Secretary

This Act was received by the Governor this <u>1444</u> day of <u>October</u>, 1997, at <u>8:15</u> o'clock <u>a</u>.M.

Assistant Staff Officer Governor's Office

Public Law No. 24-93



SEP 3 0 1997

Refer to Legislative Secretary

The Honorable Antonio R. Unpingco Speaker Twenty-Fourth Guam Legislature Guam Legislature Temporary Building 155 Hesler Street Agana, Guam 96910

OFFICE OF THE LEGISLATIVE SECRETARY
ACKNOWLEDGMENT RECEIPT
Received By Joni Annalasta
Time <u>3 p.m.</u>
Dete_9-30-97

Dear Speaker Unpingco:

Enclosed please find Bill No. 114 (COR), "AN ACT TO AUTHORIZE THE GOVERNOR TO EXCHANGE LOT NOS. 17 AND 18, BLOCK 24, NEW AGANA, GUAM, TO FRANCIS L. MOYLAN AND YUK LAN MOYLAN.", which I have vetoed.

According to the records, Francis L. Moylan and Yuk Lan Moylan were compensated for this land, and the funds were deposited with the court. The owners did not challenge this compensation, nor did they withdraw the compensation from the court.

According to the committee report on the public hearing on Bill No. 114, one individual asserted that there is a question of ownership of the lots, and the ownership may not lie with the Moylan's. None of these issues raised at the public hearing were resolved in the legislation.

The Chamorro Land Trust Commission reports that Lot No. 17 and 18, Block 24, New Agana are now in the Chamorro Land Trust Available Lands Inventory.

Exchanging land whose status is this unclear is not advisable.

Very truly yours,

Carl T. C. Gutierrez Governor of Guam

Attachment

cc: The Honorable Joanne M. S. Brown Legislative Secretary 60453

Uffice of the Speaker ANTONIO B_UNPINGCO Dare. 300 Time. Rec'd hv: HASKI Print Name (

TWENTY-FOURTH GUAM LEGISLATURE 1997 (FIRST) Regular Session

CERTIFICATION OF PASSAGE OF AN ACT TO THE GOVERNOR

This is to certify that Bill No. 114 (COR), "AN ACT TO AUTHORIZE THE GOVERNOR TO EXCHANGE LOT NOS. 17 AND 18, BLOCK 24, NEW AGANA, GUAM, TO FRANCIS L. MOYLAN AND YUK LAN MOYLAN," was on the 15th day of September, 1997, duly and regularly passed.

ANTHONY C. BLAZ Acting Speaker

Attested:

IOANNE M.S. BROWN

Senator and Legislative Secretary

This Act was received by the Governor this _22 and day of ______ day of ______ day of _______ day of _______ 2:45 _____ o'clock P____.M. Assistant Staff Officer Governor's Office APPROVED: CARL T. C. GUTIERREZ Governor of Guam Date: Public Law No.



COMMITTEE ON AGRICULTURE, LAND, HOUSING, COMMUNITY & HUMAN RESOURCES DEVELOPMENT

SENATOR JOHN CAMACHO SALAS CHAIRMAN

September 5, 1997

The Honorable Antonio R. Unpingco Speaker Twenty-Fourth Guam Legislature 155 Hesler Street Agana, Guam 96910

Dear Mr. Speaker:

The Committee on Agricultural, Land, Housing, Community & Human Resources Development to which was referred Bill No. 114, has had the same under consideration and now wishes to report back the same with the recommendation **TO DO PASS**.

The Committee votes are as follows:

To Do Pass	5
Not To Pass	1
Abstain	0
Other (Off-Island)	0

A copy of the Committee's report and other pertinent documents are enclosed for your reference and information.

sincerely,

/Senator John Camacho Salas Chairman

Attachments



SENATOR JOHN CAMACHO SALAS

CHAIRMAN

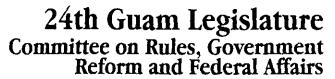
COMMITTEE ON AGRICULTURE, LAND, HOUSING, COMMUNITY AND HUMAN RESOURCES DEVELOPMENT

VOTING SHEET

Bill Number 114

Title An Act to authorize the Governor to exchange Lot Nos. 17 and 18, Block 24, New Agana, to Francis L. Moylan and Yuk Lan Moylan.

	TO DO PASS	NOT TO PASS	ABSTAIN	INACTIVE FILE
John C. Sols	L			
John Camacho Salas, Chairman				,,,,,
Edwardo J. Cruz, M.D., Vice-Chairman				
Elizabeth Barrett-Anderson, Member				
Larry F. Kasperbauer, Member				
Felix P. Camache, Member				
Carlotta Leon Guerrero, Member				
Thomas C. Ada, Member				
William B.S.M. Flores, Member	/	/		
Frank B. Aguon, Jr., Member	V			



Senator Mark Forbes, Chairman



FEB 1 0 1997 memorandum

TO:	Chairman
	Committee on Agriculture, Land, Housing, Community and Human
	Resources Development

FROM: Chairman Committee of Rules, Government Reform and Federal Affairs

SUBJECT: Referral-Bill No. 114

The above Bill is referred to your Committee as the principal committee. It is recommended you schedule a public hearing at your earliest convenience.

Thank you for your attention to this matter.

MARK FORBES

Attachment

H

(1)



DEPA: MENT OF LAND MANAGE INT (DIPATTAMENTON TANO') Government of Guam P.O. Box 2950 Agana, Guam 96910 Tel: (671) 475-LAND • Fax: (671) 477-0883



F. L. G. CASTRO Director

JOAQUIN A. ACFALLE Deputy Director

JOSEPH F. ADA Governor

FRANK F. BLAS Lieutenant Governor

OCT 07 1993

EXHIBITA

Memorandum

To: The Governor

From: Director, Department of Land Management

Subject: Disposal of Government Land by Exchange Lot Nos. 17 and 18, Block No. 24, Agana

Reference: Applicant - Mr. F.L. Moylan - represented by Mr. Thomas Keeler, Attorney-At-Law

This seeks your approval to a proposed exchange of Mr. Moylan's District Court Land Condemnation Proceedings of his Lot Nos. 4951, 169AG, 559AG, 564AG, 604AG, 602AG, 734-1AG and 624AG, Agana, Guam, for government properties, Lot Nos. 17 and 18, Block No. 24, New Agana.

To effectuate this request, legislation is needed since statutory procedures for disposal has been repealed as a result of the enactment of Public Law 12-226 (Chamorro Land Trust Commission Act).

Agencies input were sought relative to the subject matter and those responded were favorable except Bureau of Planniing, indicating that <u>Declaration of Taking</u>; that "the sum of money estimated... to be just compensation for the lands...taken was deposited in the Registry of the District Court of Guam for the use and benefit of the persons entitled thereto."

Mr. Keeler representing Mr. Moylan, addressed Bureau of Planning's concern (copy attached) that the parties stipulated judgment in Civil Action No. 38-66, entered by order of the District Court of Guam on March 2, 1993, specifically provides for the land exchange. Copies of all pertinent data are attached for your review and references.



Memo - The Governor Subject: Land Exchange F. L. Moylan Page 2 of 2

The exchange will be on a value for value basis which will be determined by two (2) licensed appraisers to be provided by the applicant at his expense for all properties involved at a later date.

In light of the above, we recommend the proposed exchange. Should you agree with our recommendation, a letter of transmittal to the Speaker is attached for your signature.

ABTRO

Attachment

12-8-93



Territory of Gacom

Troitwown Suam OPPICE OF THE CONVERSION

UPISINAN I MAGA LAIB AITANA, GUAM GOID LIS A

Honorable Joe T. San Agustin Speaker Twenty-Second Guam Legislature P.O. Box CB-1 Agana, Guam 96910

Dear Mr. Speaker:

Forwarded for your review and expeditious action is a proposed exchange requested by Mr. F.L. Moylan who is represented by Thomas Keeler, Attorney-At-Law; District Court Land Condemnation Proceedings of his Lot Nos. 49S1, 169AG, 559AG, 564AG, 604AG, 602AG, 734-1AG, and 624AG, Agana, Guam, for government properties, Lot Nos. 17 and 18, Block No. 24, New Agana.

To effectuate this request, legislation is needed since statutory procedures for disposal has been repealed as a result of the enactment of Public Law 12-226 (Chamorro Land Trust Commission Act).

Agencies input were sought relative to the subject matter and those responded were favorable except Bureau of Planning, indicating that <u>Declaration of Taking</u>; that "the sum of money estimated... to be just compensation for the lands...taken was deposited in the Registry of the District Court of Guam for the use and benefit of the persons entitled thereto."

Mr. Keeler representing Mr. Moylan, addressed Bureau of Planning's concern (copy enclosed) that the parties stipulated judgment in Civil Action No. 38-66, entered by order of the District Court of Guam on March 2, 1993, specifically provides for the land exchange. Copies of all pertinent data are enclosed for your review and references.

The exchange will be on a value for value basis which will be determined by two (2) licensed appraisers to be provided by the applicant at his expense for all properties involved at a later date.

Letter - The Speaker Subject: Land Exchange F. L. Moylan Page 2 of 2

. N 201

÷,

In light of the above, I have given my consent and I trust the Legislators will do likewise.

Si Yu'os' Ma'ase',

- - - ---

JOSEPH F. ADA Governor of Guam

Enclosure

۰.



MAR 2 1 1997

The Honorable Antonio R. Unpingeo Speaker Twenty-Foorth Guam Legislature Guam Legislature Temporary Building 155 Hesler Street Agana, Guam 96910

OFFICE OF THE LEGISLATIVE SECRETARY
ACKNOWLEDGMENT RECEIPT
Received By D-ST-+-
Time 10:47
Date 3/24/07

Dear Speaker Unpingeo:

Enclosed please find him No. 152 (COR), "AN ACT TO AMEND AND CORRECT THE DEPARTMENT OF LAND MANAGEMENT'S DOCUMENT NO. 563740. LANDS TRANSFERRED TO THE CHAMORRO LAND TRUST COMMISSION, FO REVERSE THE ERRONEOUS TRANSFER OF PRIVATELY HELD PROPERTY; AND TO CORRECT DLM DOCUMENT NO. 563740.", which I have signed into law today as Public Law No. 24-15.

I am pleased to help remove a cloud hanging over the titles to 22 privately owned loss which had been mistakenly transferred to the Chamorro Land irust Commission. These property owners were forced to wait for more man three years for the Legislature to enact this simple corrective weasure, which eliminates 22 erroneous entries in a Department of Land Macagement document.

these property owners the new make cell use of the property that is eightfully theirs.

Merry Scott gours.

Cast 1. C. Oulienez

00116

Office of the bikeker - (7<u>20182</u>0/****0** ANTONE : : Date: Rec'd by: My Print Name:

EXHIBIT

Post Office Box 2950, Agana, Guam 96910 = (671)472-8931 = Fax: (671)477-GUAM

TWENTY-FOURTH GUAM LEGISLATURE 1997 (FIRST) Regular Session

CERTIFICATION OF PASSAGE OF AN ACT TO THE GOVERNOR

This is to certify that Bill No. 152 (COR), "AN ACT TO AMEND AND CORRECT THE DEPARTMENT OF LAND MANAGEMENT'S DOCUMENT NO. 503740, LANDS TRANSFERRED TO THE CHAMORRO LAND TRUST COMMISSION, TO REVERSE THE ERRONEOUS TRANSFER OF PRIVATELY HELD PROPERTY; AND TO CORRECT DLM DOCUMENT NO. 503740," was on the 8th day of March, 1997, duly and regularly passed.

ONIO R. UNPINGCO Speaker

Attested:

JOANNE M.S. BROWN Senator and Legislative Secretary

Assistant Staff Officer Governor's Office

APPROVED:

ARL T. C. GUTIERREZ

Governor of Guam

3-21-97 Date:

Public Law No. _24-15

TWENTY-FOURTH GUAM LEGISLATURE 1997 (FIRST) Regular Session

Bill No. 152 (COR)

As amended on the floor.

Introduced by:

J. C. Salas E. J. Cruz Mark Forbes A. L.G. Santos T. C. Ada F. B. Aguon, Jr. E. Barrett-Anderson A. C. Blaz J. M.S. Brown Felix P. Camacho Francisco P. Camacho M. C. Charfauros W. B.S.M. Flores A. C. Lamorena V C. M. Leon Guerrero L. Leon Guerrero V. C. Pangelinan F. E. Santos

A. R. Unpingco

J. WonPat-Borja

1

AN ACT TO AMEND AND CORRECT THE DEPARTMENT OF LAND MANAGEMENT'S DOCUMENT NO. 503740, LANDS TRANSFERRED TO THE CHAMORRO LAND TRUST COMMISSION, TO REVERSE THE ERRONEOUS TRANSFER OF PRIVATELY HELD PROPERTY; AND TO CORRECT DLM DOCUMENT NO. 503740.

1

BE IT ENACTED BY THE PEOPLE OF THE TERRITORY OF GUAM:

Legislative Findings. In compliance with Chapter 75, Title 21 Section 1. 1 of the Guam Code Annotated, the Department of Land Management (DLM) 2 administratively transferred in February of 1994 to the Chamorro Land Trust 3 Commission unreserved government of Guam parcels as identified in DLM 4 Document No. 503740. It was discovered thereafter that some privately held 5 property was inadvertently and erroneously included in this transfer. The 6 government must now act expeditiously to correct these errors by transferring these 7 lots out of the inventory of the Chamorro Land Trust Commission and back to their 8 9 rightful owners.

Section 2. Removal of Privately Held Properties from the Chamorro
 Land Trust Commission Inventory. The following listings shall be removed
 from the Chamorro Land Trust Commission inventory:

13 1. Lot 9, Block 23, Agana, owned by Jack C.S. and Nicole C. Woo, as 14 referenced in Warranty Deed Document No. 413481;

15 2. Lot 5, Block 13, Agat, owned by Federico R. & Arlean M. Taimanglo,
16 as referenced in Deed Document No. 287070;

17 3. Tract 256, Lot 1 (formerly a part of Lot 5369-1-7), Barrigada, owned 18 by Concepcion Q. Acfalle, as referenced in Document No. 285156;

4. Tract 256, Lot 2 (formerly a part of Lot 5369-1-7), Barrigada, owned
by Juan A. and Guadalupe S.A. Muna, as referenced in Deed of Conveyance
Document No. 471474;

5. Lot 18-1, Block F, Tract 9, Barrigada, owned by Juan A. & Dolores U.
Camacho, as referenced in Deed of Exchange Document No. 485134;

6. Lot 10129-1, Dededo, owned by Lawrence F. & Carmen Artero Kasperbauer, as referenced in Deed of Exchange Document No. 105564;

7. Lot 121-1 (Suburban), Inarajan, owned by Louise D. Cruz a.k.a.
Louise D. Backstrom, as referenced in Decree Document No. 254478 and
Certificate of Title No. 61833;

8. Lot 128 (Urban), Inarajan, owned by Jose M. Leon Guerrero, as referenced in Document No. 293564;

1 9. Lot 8, Merizo, owned by Charles and Ana Hambley, as referenced in 2 Deed Document No. 086366;

10. Lot 10, Merizo, owned by Charles and Ana Hambley, as referenced in
Deed Document No. 091166;

5 11. Lot 12, Merizo, owned by Charles and Ana Hambley, as referenced in 6 Ouitclaim Deed Document No. 413474;

12. Lot 323, Merizo, owned by Nicolas B. Ada and Juan A. San Nicolas,
as referenced in Deed Document No. 236030, and distributed to Rufina S.N. Cruz
and Maria S.N. Barcinas as referenced in Decree of Distribution Document No.
115245;

11 13. Lot 54-1, Merizo, owned by the Archbishop of Guam, Roman Catholic
12 Church, as referenced in Guaranteed Claim Document No. 2563;

13 14. Lot 54-R1, Merizo, owned by the Archbishop of Guam, Roman 14 Catholic Church, as referenced in Guaranteed Claim Document No. 2563;

15 15. Lot 3368, Ordot, owned by Jose Cruz Blas, as referenced in Deed of
16 Exchange Document No. 092656;

17 16. Lot 3323-1, Chalan Pago, owned by Bernardo P. and Maria A. Lizama, 18 as referenced in Deed of Exchange Document No. 102927;

17. Lot 5022-1NEW-R1, Tamuning, owned by Chamorro Equities, Inc., as
 referenced in Deed Document No. 83864 and Certificate of Title No. 83864;

18. Lot 5173-REM-R1, Tamuning, owned by Francisco D. Perez, as
 referenced in Document No. 451307 and Document No. 381742;

19. Lot 1, Block 5, Tract 1427, Tamuning (a.k.a. Lot 5148-5-G, Dededo),
owned by Fernando R. Mendiola, as referenced in Quitclaim Deed Document No.
311828, Map Document No. 495520, Map Document No. 517823, and Certificate
of Title No. 77664;

27 20. Lot 121, Umatac, consolidated into Tract 104 (Land for the Landless),
28 but held in private ownership;

29 21. Lot 7129, Yigo, owned by Lisa Wu (a.k.a. Shieh Toshiko & others), as
30 referenced in Deed Document No. 502889;

1 22. Lot 123, Yona, owned by Stephen M.A. Cruz, as referenced in Deed 2 Document No. 539333;

Section 3. Corrections to DLM Document No. 503740. The

•

3

4 Department of Land Management is hereby directed to make the necessary 5 corrections to DLM Document No. 503740, deleting the lots referenced in Section 2 6 above, and to forward to the Chamorro Land Trust Commission within 30 days of 7 the enactment of this Act a corrected listing.

8 Section 4. (a) Legislative Finding. The Guam Legislature finds that 9 due to an oversight in its rezoning of multiple Harmon lots from "A" to "M-1," in 10 Public Law 21-55, Lot Number 5242-2-2-R2 was mistakenly indicated in place of 11 Lot Number 5242-2-R4. In order to correct this error in Section 9 of Public Law 12 21-55, the Guam Legislature hereby finds the following rezoning to be necessary 13 and fair.

14 (b) Lot Rezoned. Lot 5242-2-R4, situated in the Harmon area of the 15 Municipality of Dededo, and owned by Sung Hee Development, Inc., being suitable 16 and appropriate for light industrial use and warehouse facilities, is hereby rezoned 17 from Agricultural ("A") to Light Industrial ("M-1").

4

LED DISTRICT COURT OF GUAM FEB 1.8 1997

MARY L. M. MORAN CLERK OF COURT

Attorneys for Defendants Francis L. Moylan and Yuk Lan Moylan

IN THE DISTRICT COURT OF GUAM TERRITORY OF GUAM

THE COVERNMENT OF GUAM,

Plaintiff,

VS.

6,390.56 SQUARE METERS OF LAND, more or less, situated in AGANA; and FELINO B. AMISTAD, et al., and UNKNOWN OWNERS,

Defendants.

THE GOVERNMENT OF GUAM,

Plaintiff,

VS.

4,255.81 SQUARE METERS OF LAND, more or less, situated in AGANA; and ANTONINA M. GUZMAN, et al.,

Defendants.

THE GOVERNMENT OF GUAM,

Plaintiff,

}

)

VØ.

4,966.20 SQUARE METERS OF LAND, more or less, situated in AGANA; and TOMAS SANTOS TANAKA, et al., CIVIL ACTION NO. 38-66

CIVIL ACTION NO. 130-69

CIVIL ACTION NO. 148-73




EXHIBIT C

Civil Action Nos. 38+66, 130-69 4 148-73 Stipulation and Order Page 2

Defendants.

STIPULATION FOR MODIFICATION OF TRIAL DATE AND ORDER

WHEREAS, on August 7, 1996 the Court granted a stipulation modifying the trial date on the basis that Defendants Francis L. Moylan and Yuk Lan R. Moylan were in the process of attempting to secure a public hearing date to hear their Bill Number 283, introduced by Speaker Don Parkinson, from the Guam Legislature authorizing the exchange of their condemned properties for Lots 17 and 18 of Block 24, Agana, Guam; and,

WHEREAS, another Bill, Number 694, was also introduced by Senators to pass into law the legislation on behalf of Mr. Francis L. Moylan and Mrs. Yuk Lan R. Moylan; and,

WHEREAS, on December 10, 1996 the Committee on Housing and Community Development held a public hearing for Bill Number 283 in conformance with the Standing Rules of the Twenty-Third Guam Legislature; and,

WHEREAS, the Twenty-Third Guam Legislature did not have sufficient time to vote upon either of the Bills because of the pending budget legislation; and,

WHEREAS, on January 6, 1997 the Twenty-Fourth Guam Legislature was inaugurated and all previous bills under the Twenty-Third Guam Legislature have to be reintroduced into the Twenty-Fourth Guam Civil Action Ros. 38-66, 130-69 £ 148-73 Stipulation and Order Page 3

Legislature; and,

WHEREAS, Mr. Francis L. Muylan and Mrs. Yuk Lan Moylan diligently worked to have the previous bills reintroduced as Bill Number 114 (Exhibit A); and,

WHEREAS, the new Chairman of the Committee on Agriculture, Land, Housing, Community Planning and Human Resources Development, must now schedule a public hearing on Bill Number 114 in conformance with the newly adopted Standing Rules of the Twenty-Fourth Guam Legislature; and,

WHEREAS, Mr. Francis L. Moylan and Mrs. Yuk Lan Moylan expect that Bill 114 will soon be scheduled for public hearing; and,

WHEREAS, it is in the best interests of the parties to permit additional time to consummate the land exchange.

NOW THEREFORE IT IS HEREBY STIPULATED and AGREED based on the foregoing progress that:

1. The parties shall have six (6) months from the date hereof to attempt to consummate a land exchange, and the trial in this matter heretofore scheduled to commence on February 17, 1997 at the hour of 9:30 a.m. shall be rescheduled to August <u>18</u>, 1997 at the hour of <u>9:30</u> <u>a</u>.m. pursuant to the March 15, 1994 stipulation entered into between the counsels.

Civil Action Nos. 38-66, 130-69 & 148-73 Stipulation and Order Page 4

> CALVIN C. HOLLOWAY, SR. Attorney General of Guam Attorneys for Plaintiff

Dated:

FEB 1 4 1997 By:

S Patrick Masap

PATRICK MASON, Deputy Attorney General

ROBERT J. TORRES, P.C. Attorneys for Defendants Francis L. Moylan and Yuk Lan Moylan

Dated: Jubrusry 14, 1997

TORRES, JR., a

ROBERT JA TORRES, JR., duly licensed employee.

SO ORDERED this day of February, 1997.

By:

T- Goodwin

HONORABLE ALFRED T. GOODWIN Designated District Judge



Tomating of Guam. Tomations Guam ND & COUPHENT MAY ZE II DO AN '91

UPPER OF THE GOVERNOR UPPERAN I MALA LANI AGANA, DUAH SEPU LISA,

MAY 17 1991

The Honorable Joe T. San Agustin Speaker, Twenty-First Guam Legislature 155 Hessier Street Agana, Guam 96910

Dear Mr. Spsaker:

Transmitted herewith is Bill No. 213, which has been signed into law this date as Public Law No. 21-26.

Sincerely,

FRANK F. BLAS

FRANK F. BLAS Governor of Guam Acting

Attachment





TWENTY-FIRST GUAM LEGISLATURE 1991 (FIRST) Regular Session

CERTIFICATION OF PASSAGE OF AN ACT TO THE GOVERNOR

This is to certify that Substitute Bill No. 213 (COR), "AN ACT TO AUTHORIZE THE GOVERNOR TO SELL LOT 10, BLOCK 24, NEW AGANA TO GEORGE WILLIAM PEREIRA MUNA," was on the 2nd day of May, 1991, duly and regularly passed.

Speaker

Attested:

PILAR C

Senator and Legislative Secretary

This Act was received by the Governor this <u>144</u> day of <u>Mut</u> 1991, at <u>2:00</u> o'clock <u>0</u>.m.

Assistant Staff Officer Governor's Office

APPROVED:

FRANK F. BLAS Governor of Guam Acting Date: MAY 17 1991

Public Law No. 21-26

TWENTY-FIRST GUAM LEGISLATURE 1991 (FIRST) Regular Session

Bill No. 213 (COR) As substituted by the Committee on Rules

. 🔊 🔊

Introduced by:

C. T. C. Gutierrez M. D. A. Manibusan J. G. Bamba_ J. T. San Agustin J. P. Aguon E. P. Arriola A. C. Blaz M. Z. Bordallo D. F. Brooks H. D. Dierking E. R. Duenas E. M. Espaidon P. C. Lujan G. Mailloux D. Parkinson M. J. Reidy M. C. Ruth F. R. Santos D. L. G. Shimizu T. V. C. Tanaka A. R. Unpingco

AN ACT TO AUTHORIZE THE GOVERNOR TO SELL LOT 10, BLOCK 24, NEW AGANA TO GEORGE WILLIAM PEREIRA MUNA.

1

BE IT ENACTED BY THE PEOPLE OF THE TERRITORY OF GUAM:

2 Section 1. Legislative statement. The Legislature finds that 3 George William Pereira Muna owned property, formerly designated as Lot 4 314, Old Agafia, containing a total area of 158.38± square meters, which was 5 condemned and taken by the government of Guam as part of the Agafia 6 Fractional Lot Program, and most it is now part of Lot 10, Block 24, New 1 Agaña (the "New Lot"). The government of Guam did not give just 2 compensation for this land-taking. Under the Agaña Fractional Lot Program, 3 Mr. Muna, as owner of the largest fractional lot included within the New Lot 4 has priority to purchase it and he desires to exercise his priority and to so 5 purchase the New Lot.

 $\sum_{i=1}^{n} \sum_{j=1}^{n} \sum_{i=1}^{n} \sum_{i=1}^{n} \sum_{i=1}^{n} \sum_{j=1}^{n} \sum_{i=1}^{n} \sum_{i$

6 Section 2. Authorization. The Governor is authorized to sell Lot 10, 7 Block 24, New Agafia, containing a total area of 533.04± square meters, at its 8 acquisition cost plus an additional twenty-five percent (25%) fee for 9 administrative services to the qualified applicant, George William Pereira 10 Muna.

ACKNOWLEDGEMENT RECEIPT APR 11 1996 1996 The Honorable Angel L.G. Santos Senator and Chairman, Scommittee on Housing and Communi Development APR 1 1 1995 Twenty-Third Guam Legistatize Z324 West Soledad Avenue Agana, Guam 396910 1. 11-9% 10:16receiver BILL NUMBER 283; PUBLIC HEARING SCHE SUBJECT: OFFICEDea Senator_Santos: furtherence of my (F.L.) meeting at your office, please 199 pies our attached deeds you requested to the Agana Drie. The lots are identified in Bill Number 283, which seeks to exchange the Agana lots for Agana Lot Numbers 17 and 10 Fracthonal fors that were taken from us by the Government of Guam. these Agana lots for Agana Lot Numbers 17 and 18, located within Print Block 24. It is our understanding that the Guam Legislature has in the past exchanged Agana lots for others, including Mr. William P. Muna P.L. 21-26), whose property was condemned at the same times ours Moreover, it is our further understanding that you publicly yas. supported the Lujan Agana Land Exchange in a recent public hearing Held on Bill Numbers 320 and 336. Because we are the last remaining Agana property owners who have yet to be fairly compensated, we respectfully ask that you, as Chairman of the Committee on Housing and Community Development schedule our public hearing as soon as possible. As you know we are getting older and do not wish to depart this earth without seeing that a wrong committed years ago against us is finally righted. 4/11/96 If we can be of any further assistance in this regard please .do not hesitate to contact us at our address/phone below or Attorney Douglas Moylan at 477-0000. Thank you. Sincerely, Francis L. Moylan Yuk Lan R. Moylan P.O. Box DF Agana, Guam 96910 ece <u>(</u>671) 472-6738 /1/ osures ACKNOWLEDGI 0 APR 1996 RECEIPT Received By Time Date M. C. Lin Gumm

April 9, 1996 6-24-169 6-23 (559-2 Bantos

734 194

The Honorable Angel L.G. Santos Senator and Chairman, Committee on Housing and Community Development Twenty-Third Guam Legislature 324 West Soledad Avenue Agana, Guam 96910

SUBJECT: BILL NUMBER 283; PUBLIC HEARING SCHEDULING

Dear Senator Santos:

In furtherance of my (F.L.) meeting at your office, please find copies our attached deeds you requested to the Agana fractional lots that were taken from us by the Government of Guam. The lots are identified in Bill Number 283, which seeks to exchange these Agana lots for Agana Lot Numbers 17 and 18, located within Block 24.

It is our understanding that the Guam Legislature has in the past exchanged Agana lots for others, including Mr. William P. Muna (P.L. 21-26), whose property was condemned at the same times ours was. Moreover, it is our further understanding that you publicly supported the Lujan Agana Land Exchange in a recent public hearing held on Bill Numbers 320 and 336.

Because we are the *last* remaining Agana property owners who have yet to be fairly compensated, we respectfully ask that you, as Chairman of the Committee on Housing and Community Development, schedule our public hearing as soon as possible. As you know we are getting older and do not wish to depart this earth without seeing that a wrong committed years ago against us is finally righted.


If we can be of any further assistance in this regard please do not hesitate to contact us at our address/phone below or Attorney Douglas Moylan at 477-0000. Thank you.

Sincerely,

yek Lan R. Moylan .

604-1 10 24

Francis L. Moylan Yuk Lan R. Moylan P.O. Box DF Agana, Guam 96910 (671) 472-6738



Enclosures

DEED RY THESE PRESENTS, that I, Beatrice Ida Carrido ted territory of (main, for and in consideration of

ľ

1 . B.

4

.

. 8

0

10

11

12

,13 14

15

46 17

.18

19

- 20

21

22

3

24 74

-1-1-1011an (51 វិតណ៍ទាត់

hereby ack d. do her by give, g movey unto Prancis 1/ and this iss Hoylan, their ni asalgin

forever, all that certain place or al of land situated in the tand b

of 10th Sta in ing an er scont

÷;14h 100 constances thereinto belonging or in

remainder, and rem ainders, ts, issues and nd reversions. thereof, and also, all estate, right, dille h dower, roosession, claim, and shemand whatsoeve at law and in equity

the said party of the circle parts of sinked to the above grant in the state the apportenances, being the same

of Final Distribution to the granter in the Estate of Jo by D conveyed

bate Matter No. 48-46 dated the, 4th day of October, 195 Ada Fajarang, Pro


and I do hereby, for myself and my heirs, executors, and administra and grantee, his beirs and accigns, that I am lawfully set cov

free from all incumbrances; that I 5n fee They are d right to sell and con ey the e as aforesaid; that I will, and m have a heirs, executors, and administrators shall surrant and defend the and to the

and assignes, forever against the lawful claims and said gran tee, his heirs 2.15 r fri e

IN WITNESS WHEREOF I have a hi i

, 1959, at the Otty of Agana, of Guess



FEE CHARGED & COMPANY IN VOUCHER No. 45377

VISTATEN FOILS

E GATT

815 (194)

DEED OF REAL PROPERTY

ME. JOSE C. MANIBUSAN, C.I. No. 253, and MARIA ESPINOSA MANIBUSAN, C.I. No. 254, husband and wife, both being American citizens, of legal age and residents of Barrigada, territory of Guam, hereinafter referred to as Grantors, for and in consideration of TWO THOUSAND (\$2,000.00) DCLLARS, the recaipt whereof is hereby acknowledged, do give, grant, and convey to FRANCIS L. MOYLAN, and YUK LAN MOYLAN, husband and wife, both being of legal age, American citizens, and residents of the City of Agana, territory of Guam, hereinafter referred to as Grantees, as joint tenants, all that real property situated in the City of Agana, territory of Guam, known and described as follows:

> Lot No. 624 City of Agana Territory of Guan As covered by Grantors' certificate of guaranteed claim number 2829.

And Grantors covenant with Grantees that the former are now seized in fee simple of the property granted; that the latter shall enjoy the same without any lawful disturbance; and that the Grantors will warrant to the Grantees all the said property against every person lawfully claiming the same.

IN WITNESS WHEREOF, we have hereunto set our hands this it. day of January, 1957, in the City of Agana, territory of Guam.

Mary Past 161 JOSE C. MANIBUSAN

88

A Saux MARIA ESPINOSA MANIBUSAN

11.7

Notary Public in and for the territory of Guam. My commission expires

TERRITORY OF GUAM)

The second s

On this day of ______, 1957, before me, a Notary Public in and for the territory of Guam, personally appeared JOSE C. MANIHUSAN and MARIA ESPINOSA MANIHUSAN, known to me to be the persons whose names are subscribed to the foregoing Deed of Real Property, and they acknowledged to me that they executed the same. Witness my hand and seal of the same.

Witness my hand and seal, at Agana, Guam, the day and year first above mentioned.



PRESENTATION NO. $3257/$ ESTATE NO. $93/$ (Urban) RECORD NO. 3 (Suburban) This instrument was filed for record on 25 day of 4466 . 19 57 at $3:30$ P. M., and duly recorded in Book 4166 of 41666 of 41666 of 41666 of 416666 of $41666666666666666666666666666666666666$	PRESENTATION NO. $3257/$ ESTATE NO. $93/$ (Urban) RECORD NO. 3 (Suburban) This instrument was filed for record on 25 day of $312/$ 19 57 at $3:30$ P. M., and duly recorded in Book $312/$ of Deeds, Plato at page $19/$	UNINCORPORATED TERRITORY OF
ESTATE NO. <u>93/</u> (Urban) RECORD NO. <u>3</u> (Suburban) This instrument was filed for record on <u>25</u> day of <u>9647</u> . 19 <u>57</u> at <u>3:30</u> M., and duly recorded in Book <u>16154</u> of <i>Deeds</i> , <i>Photo</i> at page <u>191</u> on <u>766100000000000000000000000000000000000</u>	ESTATE NO. <u>93/</u> (Urban) RECORD NO. <u>3</u> (Suburban) This instrument was filed for record on <u>25</u> day of <u>764</u> . 19 <u>57</u> at <u>3:30</u> M., and duly recorded in Book <u>766</u> M., and duly recorded in Book <u>766</u> of <i>Deeds</i> , <i>Photo</i> at page <u>191</u> on <u>766</u> <i>March Appender Appender Appender</i> FEE CHARGED: \$ <u>7.00</u>	GUAM. CITY OF NEW AGANA SS
RECORD NO. <u>3</u> (Suburban) This instrument was filed for record on <u>25</u> day of <u>71eff</u> . 19 <u>57</u> at <u>3:30</u> <u>P</u> . M., and duly recorded in Book <u>21esty</u> of <u>aleeds</u> , <u>Photo</u> at page <u>191</u> on <u>February</u> 27, 1957 FEE CHARGED: \$ <u>7.00</u>	RECORD NO. <u>3</u> (Suburban) This instrument was filed for record on <u>25</u> day of <u>71eff</u> . 19 <u>57</u> at <u>3:30</u> P. M., and duly recorded in Book <u>71eff</u> of <i>Deeds</i> , <i>Photo</i> at page <u>191</u> on <u>Freinwary</u> 27, 1957 FEE CHARGED: \$ <u>7.00</u>	PRESENTATION NO. 32571
This instrument was filed for record on <u>25</u> day of <u>4.e.</u> 19 <u>57</u> at <u>3:30</u> <u>P</u> . M., and duly recorded in Book <u>2.listy</u> of <u>Deeds</u> , <u>Plato</u> at page <u>191</u> on <u>February</u> 27, 1957 FEE CHARGED: \$ <u>7.00</u>	This instrument was filed for record on <u>25</u> day of <u>4.e.</u> 19 <u>57</u> at <u>3:30</u> <u>P</u> . M., and duly recorded in Book <u>2.listy</u> of <u>Deeds</u> , <u>Plato</u> at page <u>191</u> on <u>February</u> 27, 1957 FEE CHARGED: \$ <u>7.00</u>	ESTATE NO 93/ (Urban)
on <u>25</u> day of <u>Hefe</u> 19 <u>57</u> at <u>3:30</u> <u>P</u> . M., and duly recorded in Book <u>Ilisty</u> of <u>elects</u> , <u>Plato</u> at page <u>191</u> on <u>Heinwary</u> <u>27,1957</u> FEE CHARGED: \$ <u>7.00</u>	on <u>25</u> day of <u>Hefe</u> 19 <u>57</u> at <u>3:30</u> <u>P</u> . M., and duly recorded in Book <u>Ilisty</u> of <u>Bleeds</u> , <u>Plato</u> at page <u>191</u> on <u>Heinwary</u> <u>27,1957</u> FEE CHARGED: \$ <u>7.00</u>	RECORD NO (Suburban)
19 <u>57</u> at <u>3:30</u> P. M., and duly recorded in Book <u>Idirity</u> of <i>Deeds, Plato</i> at page <u>191</u> on <u>Helmiany 27, 1957</u> FEE CHARGED: \$ <u>7.00</u>	19 <u>57</u> at <u>3:30</u> P. M., and duly recorded in Book <u>Ilisty</u> of Deeds, Plato at page <u>191</u> on <u>Helminary 27, 1957</u> FEE CHARGED: \$ <u>7.00</u>	This instrument was filed for record
recorded in Book <u>Idirity</u> of Deeds, Photo at page <u>191</u> on <u>Helminary 27, 1957</u> FEE CHARGED: \$ <u>7.00</u>	recorded in Book <u>Idirity</u> of Deeds, Photo at page <u>191</u> on <u>Helminary 27, 1957</u> FEE CHARGED: \$ <u>7.00</u>	on 25 day of Aletter
Deeds, <u>Chato</u> at page on	Deeds, <u>Chato</u> at page on	19 <u>57</u> at <u>3:30</u> P. M., and duly
Deeds, <u>Chato</u> at page on	Deeds, <u>Chato</u> at page on	recorded in Book of
on <u><i>Helmany</i> 27, 1957</u> FEE CHARGED: \$ <u>7.00</u>	on <u><i>Helmany</i> 27, 1957</u> FEE CHARGED: \$ <u>7.00</u>	Deeds, Cheto at page 191
		on <u>Helmwary 27. 1957</u>
PAY IN VOUCHER No. <u>20691</u>	PAY IN VOUCHER No. <u>2069</u> [FEE CHARGED: \$
		PAY IN VOUCHER No. <u>20691</u>

Su

Deputy Civil Registrar of Land Titles

START AND TRANSPORT PARA

That I, EDWARD MESA CAMACHO, U.S. Citizen, married and a resident Mangilao ____, Guam, hereafter referred to as VENDOR, for and in of consideration of the sum of seven hundred and forty dollars (\$740.00), in hand to be paid by MRS. Y.L. MOYLAN, of age, U.S.citizen, married and resident of Maite, territory of Guam, hereinafter referred to as VENDEE, do, by these presents, hereby, give, grant, bargain, sell and convey unto the said Vendee, her heirs, successors and assigns, forever, in fee simple, all that certain piece or parcel of land more particularly described as follows:

"Lot #169 - Estate #2539, Ágana, Guam Beginning at a Point marked one on plan being North 67 deg. 58 min. West, 518.00 meters from Agana Monument No. 1; thence N 74° 38' W 11.66 M. to Point 2 N150° 4' E 5.27 M. " " 3 75° 45' E 77: E 16° 52' W 17 " of beginning; 5 11 containing an Area of 62.72 Sq. M."

Together with all and singular, the tenements, hereditaments and appurtenances thereunto belonging, or in anywise appertaining, and the revision or revisions, remainder and remainders, rents, issues and profits thereof.

To have And to Hold all and singular, the said premises, together with all the appurtenances thereto belonging, unto the said VENDEE, his heirs, successors and assigns, forever.

171H day of In Witness Whereof, I have hereunto set my hand, this November, A.D., 1965, at Agana, territory of Guam.

(0.00);

Signed in the Presence of:

TERRITORY OF GUAM)) 55: CITY OF NEW AGANA)

On this 17¹¹ day of <u>Nov</u>, 19 GT, before me K.S. MOYLAN, Notary Public, personally appeared COLONAN MEST CAMACHE

known to me to be the person- whose names are subscribed to the within instrument, and acknowledge and that they executed the same.

21

IN WITNESS WHEREOF, I have hereunto subscribed my name and affixed my official seal in Agana, Guam, the date first above written.

3,4

K.S. MOTLAN Notary Public in and for the Territory of Guam, M.I., U.S.A.

My Commission Expires:

February 15, 1968

TERRITORY OF GUAM, DEPAI	RTMENT OF LAND MAN	AGEMENT .
INSTRUMENT NUMBER	63291 🐳	8. M.
This instrument was filed for day of	Pecord on7	
and duly recorded in Book, Recording Fee: =	3 81	- at Parr
, Locurang Pres ~	Voucher No.	8-943

Deputy Recorder

63291

ß

Termin, a difficult is such fundantional for the termination of the Unincomporated termitory of dura, for and in consideration of the sum of the Dollar (01.00) and other good and valuable considerations, to me paid, by F. L. Mighth and Yuk Lan Moylon, hurband and wife, residents of the Whitherperated termitory of Quam, the receipt of which is hereby achaentalged, do hereby grant, give, bargain, sell, convey and quitelaim unto the sold F. L. Meylan and Yuk Lan Moylan, husband and side, their heirs, successors and assigns forever, all of my right, title and interest in onl to that certain lot, piece, or geneel of land, togsther with any improvements thereon erected or situated, being Let No. 616, situated on New Blocks 8 and 9, "ity of Again, Unincomposated territory of Quam, described in the Moyla here is for 9,9), and comprising an area of 100.11 asume meters more or locs.

2

3

4

5

6

7

5

9

10

11

12

13

14

15 16

17 . 18

19

20

21

22

23

24

25

26

27

28

29

30

31

32

With the appurtenances thereunto belonging or in any wice appertaining, and the reversion and reversions, remainder and reveloters, rents, increase and profits thereof, and, also also the estate, right, title and interest, dower and right of dower, possession, claim and domand whatsoever, both at law and in equity, of the said party of the first part of, in and to the above granted precises and every part and parcel thereof, with the appurtenances.

And I do hereby, for myself and my heirs', executors, and administrators, covenant with the said grantees, their heirs and assigns, that I am lowfully seized in fee of the granted premises; that they are free from all incumbrances; that I have good right to sell and convey the same as aforesaid; and that I will, and my heirs, executors and administrators shall warrant and defend the same to the said grantees, their heirs and assigns, forever, against the lawful claims and demands of all persons.

, at the lity of stud territory of Gaam. 4 5 5 stor of fair day (SEAL) Caria F. Fereda 8 5 TRIBURY CARTES TERRITORY OF OWAR 1.1 3 11 lii i ababa Sefure we, w Motary Fublic in and for the Unincorporahad territory of loss, personally appeared Maria P. Pereda, 13 14 Prior agenciation of the person of the signature is subscribed 15 to the free-ing list or and the seknolledged to be that she exactly the close is verown free act and deed this $\oint \mathcal{C}^{\mathcal{H}}$ day of 15 17 18 19 20 stary Jublic in and for the Uniscorporated territory of Guam. 21My commission expires: 22 7 . 11 Gab 23 24 25 THE SCRY OF GUALS, ON WARAN 26 OTHES OF THE DECORDER сù. ---- CHEMENT NUMBER 27 This instrument was filed for record on 28 ill . 29 Recording Fre: ____ Voucher and duly recorded in Block -:1y of --30 31 Deputy R 32 117

59

· . and a second · · · · · · · 1.16/1 nde lestroment was elles far complian ______ ok _____ in the at Page and duly recorded in Look and duly recorded in Ebok ______ of Page _____ of Page ______, Recording Fee: _____ Veucher No. /_____ •••••

2 2 7

1.510.71 ÀTT. TH V terio Garrido Salas and That we, Garrido Salas, citizens of the Unincorporated territory of Guam, for and in consideration of the sum of One (\$1.00) Dollar and other considerations to us paid by Brancis L. Moylah and , of the Unincorporated territory of Guam on the 24th day of Yuk Lan Moylan Dece do hereby grant, give, bargain, sell, convey and set over unto r 1959. the said Francis. L. Moylan and Yuk Lan Moylan, their heirs and assigns forever all our title and rights and interest in and to the certain piece or parcel of property known as Old Lot #602, Agana, and more particulary described as follows:

	Course	Bearing	Distance
	1-2	N 82021N	13.35 H
	2 - 3	N 70051W	10 . 31 M
	8 - 4	S 81°51'E	11-94 N
	4 - 5	S 820241E	1.51 M
	5 - 6	S 60001W	2.66 M
.	6-1	5 7 ⁰ 321W	7•56 M
	Hon - 1	N 48°34'W	410-89 M

Area 137.26 Square Meters

presently situated in Block #7 New Agana.

2

3

4 5

6

7

8

9

10

20

2

24

25

26

27

2

- 29

30

ЭJ RD.

21 TO HAVE AND TO HOLD the premises hereinabove conveyed unto the said 22 Francis L. Moylan and Yuk Lan Moylan, their beirs and assigns forever. whe do further warrant and covenant with the said Francis L. Moylan and Juk Lan Moylan that we are seized in fee simple of the property granted; that the latter shall enjoy the same without any lawful disturbances; that the same is free from encumbrances; that the grantors and all persons acquiring any interest in the same through or by us will on demand execute and deliver unto the said Francis L. Koylan and Yuk Lan Moylan any further assurance of the same that may be reasonably required; and warrant to the said Francis L. Moylan and Yuk Lan Moylan all the said property against any person lawfully

1415(19/0) I have hereunto set my hand and sea1 this 037,806

day

of December 1959 at Agana, Guate 2 Garrido Salae Grantor 3 Ø 4 ido Salas Granto 5 UNTICORPORATED TERRITORY OF GUAN) 6 5 3 CITY OF AGANA 7 Before me, a notary public, personally appeared Emeteric Garrido Salas 8 and Auria Garrido Salas, known to me to be the persons who subscribed the . 9 foregoing deed, and acknowledged to me that they executed the same of their 10 own free act and deed this 28 day of December, 1959. 11 Puulic in and for the Un-7 been 12 incorporated territory of Guam. 13 Hy contission expires: 4/12/62. 14 15 16 UNINCORPORATED TERRITORY OF 17 GUAM, CITY OF NEW AGANA 85 37806 18 PRESENTATION NO. (Crisms) ESTATE NO. 19 RECORD NO. 1712 20 This instrument was filed for re 21 28 day of nna (n ÛЛ M., and dub 50 22 T) 22 recorded in Book ۶L at page \mathcal{L} FEE CHARGED: \$ 10.00 25 PAY IN VOUCHER No. 92012 .26 2 .28 12.00 29 e le 31 32 037626 V

UNINCORPORATED		-
GUAM, CITY OF NI	EW AGANA	
PRESENTATION NO	D. 37.57	· · · · · · · · · · · · · · · · · · ·
ESTATE NO,	21. 7.	(Urban)
RECORD NO.		(Suburbar)
This instrumen	nt was filed for r	ecord
on	day of	- and
19at_	1:55	M., and duly
recorded in Book,	Merca-	of
- 21 2 - 11 et	at page	20
on	alune 13	1 3
FEE CHARGED: \$		
PAY IN VOUCHER	Nor	2-
. -		

Deputy Registrar of Titles

۴

·.•.

J

LION ALL INE SY THESE PRESE.TS: That I; Rosa Grus Pereda, a citizen and resident of the Unincorpor **.** 2 itory of Guam, for and in consideration of the sum of One Dollar (21.00), and other good and valuable consideration, to me paid by Francis L Noylan and Tuk Ian Moylan, of the Unincorrorated territory of Guan, do here Ι. by grant, give, bargain, sell, convey and puitclain unto the said Francis L. Moylan and Yuk Ian Moylan, their heirs and assigns forever, all my right 7 title and interest in and to the old lot No. 604-1, City of Agana, Unincorpor-: ated territory of Guar, together with the uppurtenances and all estate and 9 right of the granter in and to said premises. 10 TO MANE AND TO HOLD the presises hereinabove conveyed mito the said 11 Prancis L. Moylan and Tuk Lim Laglan, their hoirs and ancies forever. 12 in the further mariant and covenant with the said Francis L. Koylan 13 and Yuk Lan Moylan that I an seized in few simple of the property granted; 14 that the latter shall onjoy the same without any lawful disturbances; that 15 the same is free from encumbrances; that the granter and all persons acquir-16 ing any interest in the base through on by no will on decond execute and 17 deliver unto the could Francis I. heglas and Yuk Lar Coplan any further assur-18 ance of the same that may be reasonably required; and manyant to the said 19 Francis L. Hoylen and Yuk Ian Koylan Jl the sold property egainst any person 20 · 21 lavially claiming the same. Il actuis tanted, I have terounto set or hand sud soil this 244 5 Leves 1956 at Agana, Guam. 1. dir cr lot 3 Л 20 PERIODA Cail7 - 41 uid so 28 lie: Witnesses to the mark of the Grantor in made in our presen ice at her 29 51 5.011

A CARACTER STORES TO A CARACTER STORE TO A CARACTER

WILICOLPORATED TERICITORY OF SUAL F CITY OF AGAINA F Before me a Notary Public, personally appeared Hosa Cruz Fereda, identified to ne to be the person who is the granter in the for and who requested sollies 5 men and, who affixed her wark thereon and at the request of Rosa Cruz Percda, to write her name 6 7 ner wrote her name as grantor in the foregoing deed and subscribed his runs as mitness to her carl thereto. All of Ð 9 which was done in the presence of Caling me 10 The foregoing individuals being duly sworn, admouled us that they sulserfled the above dead as their bun free $\mathbf{11}$ acts and deeds in the aforesaid especities and that they know what they were 12 13 doing at that the, this suffling of Cataley 14 , 1953. 15 72 Public in 16 Uniscorporated territory of Ousa 17 y condition uspires: 4/12/6 18 UNINCORPORATED TERRITOR GUAM, CITY OF NEW AGANA 19 20 1111 CATANION NO 25227 ESTATE NO 21 RECORD NO. C .. Ę, 11 C at was filed 1 . . 10 58 13:10 $M_{\rm e}$ recorded in Book 1111 11514 at a FEE CHARGED: \$ Ī PAY IN VOUCHER No. 64735 4FY417 **新**在方台上为演绎

Soument No. 48468 is montgage on for no. 604-1 in favor of the Bank gamerica, M.J. & Sa, for the Aun 7 # 357, 848,63, tilet on trebuany 14, 1963 of 11: SUAM. agano, 19 mouch 1963 Sant Realed

PRESENTATION NO. 352 77 _ (Urban) ESTATE NO, _____ 1 8 (Suburban) 31 RECORD NO. This instrument was filed for record day of ____ 24 on _ M., and duly 3 19 at int 11recorded in Book Nei. Copl. aha at page 8 on . FEE CHARGED: \$_ PAY IN VOUCHER No.

Deputy Registrar of Titles

- C.

KNOW ALL MEN BY THESE PRESENTS, that I, Joseph Cruz Anderson, of 2106 Plant Avenue, Redondo Beach, State of California, for and in consideration of the sum of One Dollar (\$1.00) and other good and valuable considerations to me in hand paid by F. L. Moylan and Yuk Lan Moylan, husband and wife, citizens and residents of the Unincorporated territory of Guam, the receipt of which is hereby acknowledged, do hereby give, grant, bargain, sell and convey unto the said F. L. Moylan and Yuk Lan Moylan, husband and wife, their heirs and assigns forever, those two certain pieces or parcels of real estate situated in the City of Agana, Unincorporated territory of Guam, described and known as Lot No. 559-2, Block 6, and Lot 559-1, Block 23, City of Agana; and further assign to the said F. L. Moylan and Yuk Lan Moylan, husband and wife, any and all interest in or to the said two lots hereby conveyed, sold and assigned

Together with any improvements thereon situated or located therein.

With the appurtenances thereunto belonging or in any wise appertaining, and the reversion and reversions, remainder and remainders, rents, issues and profits thereof, and, also all the estate, right, title and interest, dower and right of dower, possession, claim and demand whatsoever, both at law and in equity, of the said Party of the First Part of, in and to the above granted premises and every part and parcels thereof with the appurtenances.

And I do hereby, for myself and my heirs, executors and administrators, covenants with the said grantees, their heirs and assigns, that I am lawfully seized in fee of the granted premises; and free from all encumbrances; that I have good right to sell and convey the same as aforesaid; and that I will, and my heirs, executors and administrators shall warrant and defend the same to the said grantees, their heirs and

HILD WEAL OF LILL ACTIVES

7

1

2

3

4

5

6

7

8

9

10

11

12

13

14 15

16 17

-18 19

20

21

22

23 24

25

26

27

28

29

30

31

assigns, forever, against the lawful claims and demands of

IN WITNESS WHEREOF, I have hersunto set my hand and seal this 15th day of Jonuary , 1965, in the County of , State of California.

(SEAL) Joseph Cruz Anderson sozeph bury anders

STATE OF CALIFORNIA COUNTY OF

BARBARA D. MASSIE

NOTARY PUBLIC CALIFORNIA

PRINCIPAL OFFICE IN

e .

all persons.

68

Before me, a Notary Public in and for the County of Low Grycler, State of California, personally appeared Joseph Cruz Anderson, known to me to be the person whose signature is subscribed to the foregoing instrument and who acknowledged to me that he executed the same as his own free act and deed this 15th day of January , 1968.

Barbara D. Mas Notary Public in and for the County of the Argeler, State of California

he County of Los Aperirs

My commission expires:

STATE OF CALIFORNIA COUNTY OF LOS ANGELES 85.

1

2

3

4

5 6 7

8

9

10

11

12

13

14

15

16

17

18

19

20

21

22

PHEL/ 5 MEBA

÷

(FOREIGN)

I, WILLIAM G. SHARP, County Clerk and Clerk of the Superior Court of the State of California, for the County of Los Angeles,

140321-1 1.

I, WILLIAM G. SHARP, County Clerk and Clerk of the Superior Court of the State of California, for the County of Los Angeles, which Court is a Court of Record, having by law a seal do hereby certify that Barten and Barten and Barten and Clerk of the attached acknowledgment, proof or affidavit, was at the time of taking said acknowledgment, proof or affidavit, a Notary Public FOR LOS ANGELES COUNTY, duly commissioned and sworn, with principal place of busi-ness or employment in said County, and was, as such, an officer of said State, duly author-ized by the laws thereof to take and certify the same, as well as to take and certify the proof and acknowledgment of deeds and other instruments of writing to be recorded in aid State, to take depositions and/or affidavits, and to administer oaths or affirmations, in any County in this State, and that full faith and credit are and ought to be given to his official acts; that the certify that I am well acquained with his handwriting and verily believe that the signature to the attached document is his genuine signature, and further that the annexed instrument is executed and/or acknowledged according to the laws of the State of California.

In Witness Whereof, have bereunto set my hand and annexed the scal of the

-2-

County Clark and Clerk of the Superior Coup of the State of California for,

JERRITORY OF GUAM, DEPARTMENT OF LAND MANAGEMENT OFFICE OF THE RECORDER INSTRUMENT NUMBER -م بخ This instrument was filed for record on -204 19 day of . an , 19 68 and duly recorded in Book al 2.0 A.M. any recorded in Book _____ de. at Page Voucher No. 54899 Deputy Recorder

1

L

÷

.

ANOW ALL MEN BY THESE PRESERTS, that I, Joseph Cruz Anderson, of 2106 Plant Avenue, Redondo Beach, State of California, for and in consideration of the sum of One Dollar (\$1.00) and other good and valuable considerations to me in hand paid by F. L. Moylan and Yuk Lan Moylan, husband and wife, citizens and residents of the Unincorporated territory of Guam, the receipt of which is hereby acknowledged, do hereby give, grant, bargain, sell and convey unto the said F. L. Moylan and Yuk Lan Moylan, husband and wife, their heirs and assigns forever, those two certain pieces or parcels of real estate situated in the City of Agana, Unincorporated territory of Guam, described and known as Lot No. 559-2, Block 6, and Lot 559-1, Block 23, City of Agana; and further assign to the said F. L. Moylan and Yuk Lan Moylan, husband and wife, any and all interest in or to the said two lots hereby conveyed, sold and assigned

Together with any improvements thereon situated or located therein.

With the appurtenances thereunto belonging or in any wise appertaining, and the reversion and reversions, remainder and remainders, rents, issues and profits thereof, and, also all the estate, right, title and interest, dower and right of dower, possession, claim and demand whatsoever, both at law and in equity, of the said Party of the First Part of, in and to the above granted premises and every part and parcels thereof with the appurtenances.

And I do hereby, for myself and my heirs, executors and administrators, covenants with the said grantees, their heirs and assigns, that I am lawfully seized in fee of the granted premises; and free from all encumbrances; that I have good right to sell and convey the same as aforesaid; and that I will, and my heirs, executors and administrators shall warrant and defend the same to the said grantees, their heirs and

HID MULL DU LAW OFFICE LAW OFFICE FINTON J, PHELAN, JR. 1

2

3

4

5

6

7

8

9

10 11

12

13

14

15

16 17

.18

19

20

21

22

23

24

25

26

27

28 29

30

31

assigns, forever, against the lawful claims and demands of 1 all persons. 2 IN WITNESS WHEREOF, I have hereunto set my hand and 3 seal this 15th day of Jonuary , 1965, in the County of 4 . State of California. 5 6 7 (SEAL) Joseph Cruz Anderson 8 oregh brung anders 9 10 STATE OF CALIFORNIA 68 COUNTY OF 11 12 Before me, a Notary Public in and for the County of Low Grylen, State of California, personally appeared 13 Joseph Cruz Anderson, known to me to be the person whose signa-14 ture is subscribed to the foregoing instrument and who acknow-15 ledged to me that he executed the same as his own free act and 16 deed this 15th day of Jonuary 17 , 1968. 18 Sorborn D. Massue 19 Notary Public in and for the County of Kar Grace, State of California 20 BARBARA D. MASSIE 21 NOTARY PUBLIC CALIFORNIA My commission expires: PRINCIPAL OFFICE IN 22 (FOREIGN) STATE OF CALIFORNIA

COUNTY OF LOS ANGELES 85. I, WILLIAM G. SHARP, County Clerk and Clerk of the Superior Court of the State of California, for the County of Los Angeles,

÷.,

this HOLL TIN.

I. WILLIAM Q. SHARP, County Clerk and Clerk of the Superior Court of the State of California, for the County of Los Angeles, which Court is a Court of Record, having by law a seal do hereby certify that Barthan and Barthan and Barthan and State, and State, and State, and State, duly author proof or affidavit, a Notary Public FOR LOS ANGELES COUNTY, duly commissioned and sworn, with principal place of busi-ness or employment in said County, and was, as such, an officer of said State, duly author-ized by the laws thereof to take and certify the same, as well as to take and certify the proof and acknowledgment of decds and other instruments of writing to be recorded in said State, to take depositions and/or affidavits, and to administer oaths or affirmations, in any County in this State, and that full faith and credit are and ought to be given to his official acts; that the certificato of such officer is required to be under scal; that the im-pression of his official acts is not required by law to be on file in the office of the County Clerk; I further certify that I am well acquainted with his handwriting and verily believe that the signature to the attached document is his genuine signature, and further that the annexed instrument is executed and/or acknowledged according to the laws of the State of California.

In Witness Whereof, have hereunto set my hand and annexed the seni of the

County Clerk and Clerk of the Superior Cou of the Siste of California for ounty of Los Agricles

-2-

÷

.

JERRITORY OF GUAM, DEPARTMENT OF LAND MANAGEMENT OFFICE OF THE RECORDER INSTRUMENT NUMBER <u>14204</u> م م This instrument was filed for record on . 19 day of _ A 18 (2 at 2.0 A.M. and duly recorded in Book -114 Add , Recording Fee: 21. 1 No. at Page - Voucher No. 54898 Deputy Recorder

1.

171 PØ2

INT



DEP/ MENT OF LAND MANAG: 2 (DIPATTAMENTON TANO') Government of Guam P.O. Box 2950 Agana, Guam 96910 Tel: (671) 475-LAND • Fax: (671) 477-0883



F. L. G. CASTRO Director

JOAQUIN A. ACFALLE Deputy Director

JOSEPH F. ADA Governor

FRANK F. BLAS Lieutenant Governor

OCT, 07 1993

EXHIBITA

Memorandum

To: The Governor

From: Director, Department of Land Management

Subject: Disposal of Government Land by Exchange Lot Nos. 17 and 18, Block No. 24, Agana

Reference: Applicant - Mr. F.L. Moylan - represented by Mr. Thomas Keeler, Attorney-At-Law

This seeks your approval to a proposed exchange of Mr. Moylan's District Court Land Condemnation Proceedings of his Lot Nos. 4951, 169AG, 559AG, 564AG, 604AG, 602AG, 734-1AG and 624AG, Agana, Guam, for government properties, Lot Nos. 17 and 18, Block No. 24, New Agana.

To effectuate this request, legislation is needed since statutory procedures for disposal has been repealed as a result of the enactment of Public Law 12-226 (Chamorro Land Trust Commission Act).

Agencies input were sought relative to the subject matter and those responded were favorable except Bureau of Planniing, indicating that <u>Declaration of Taking</u>; that "the sum of money estimated... to be just compensation for the lands...taken was deposited in the Registry of the District Court of Guam for the use and benefit of the persons entitled thereto."

Mr. Keeler representing Mr. Moylan, addressed Bureau of Planning's concern (copy attached) that the parties stipulated judgment in Civil Action No. 38-66, entered by order of the District Court of Guam on March 2, 1993, specifically provides for the land exchange. Copies of all pertinent data are attached for your review and references.

9 Commonwealth

Memo - The Governor Subject: Land Exchange F. L. Moylan Page 2 of 2

The exchange will be on a value for value basis which will be determined by two (2) licensed appraisers to be provided by the applicant at his expense for all properties involved at a later date.

In light of the above, we recommend the proposed exchange. Should you agree with our recommendation, a letter of transmittal to the Speaker is attached for your signature.

Attachment



DEPARTMENT OF LAND MANAGEMENT (DIPATTAMENTON TANO') GOVERNMENT OF GUAM AGANA, GUAM 96910 TEL: (671) 475-LAND - FAX: (671) 477-0883

CARL T. C. GUTIERREZ Governor MADELEINE Z. BORDALLO Lieutenant Governor

CARL J. C. AGUON Acting Director

4770883

<u>May 19, 1997</u>

FRANCISCO P. SAN NICOLAS Deputy Director

Senator John C. Salas Chairman, Committee on Agriculture, Land, Housing, Community and Human Resources Development T.S. Tanaka Building Route 4, Suite 210 Agana, Guam 96910

Re: Testimony on Proposed Bill Nos. 81 114 and 117

Hala Adai Senator Salas:

Thank you for the opportunity to comment on Bill No. 81 - An Act to Amend Section 61501 of Title 21 Guam Code Annotated Relative to Restoring the Minimum Yard and Lot Area Table; Bill No. 114 - An Act to Authorize the Governor to Exchange Lot Nos 17 and 18, Block 24, New Agana, to Francis L. Moylan and Yuk Lan Moylan; and, Bill No. 117 - An Act to Rezone Lot No. 1098-1-3-New, Mangilao From "R-1" (One-Family Dwelling) to "C" (Commercial).

Having completed our review of the three bills referenced above, the following testimony is presented on behalf of the Department of Land Management.

Bill No. 81 - An Act to Amend Section 01501 of Title 21 Guam Code Annotated Relative to Restoring the Minimum Yard and Lot Area Table.

DLM is in full support of the passage of Bill No. 81 to reinstate the setback requirements within the various zoning districts as presented. "The Yards and Lot Area Table" as stated in Bill No. 81 was inadvertently left out of Section 61501 of Chapter 61, Title 21 GCA when it was amended by Public Laws 21.72 and 22.16).

The reinstatement of the Yards and Lot Area Table, which is inclusive of density requirements, will insure that proper development in terms of adequate light, air and ventilation, as well as the health, safety and welfare of our residents, are maintained as Guam continues to develop.



1

Bill No. 114 - An Act to Authorize the Governor to Exchange Lot Nos. 17 and 18, Block 24, New Agana, to Francis L. Moylan and Yuk Lan Moylan.

DLM does not object to Bill No. 114 per se, however, we are unclear as to what parcel or parcels are being exchanged with the lots identified. It appears as though the lots previously condemned and taken by the government are now being returned under a new lot and block designation. If this is the case, i.e., if the lots are simply being returned to the Moylans under the new lot and block system of New Agana, then we would suggest that Bill No. 114 be amended to read "An Act to Authorize the Conveyance of Lot Nos 17 and 18 of Block 24, New Agana...." The return of land previously taken, minus a small acreage of 168.16 square meters, for the most part appears to be fair and equitable. The remaining 168.16 square meters must still be compensated for however in all fairness to the Moylans. Aside from this, DLM supports the passage of Bill No. 114.

Bill No. 117 - An Act to Rezone Lot No. 1098-1-3-NEW, Mangilao from "R-1" (One-Family Dwelling) to "C" (Commercial).

DLM has made its position known in past occasions pertaining to rezoning of privately owned lands by the Legislature. This practice is best left in the hands of the Territorial Land Use Commission, a job for which the Commission was created for. As such, the Department objects to the passage of Bill No. 117.

Senseramonte,


CARL J.C. &GUON Acting Director Department of Land Management

1. 18 DEPARTIE OF LAND HANAGEMENT BECAULT SECTION TORY OF GUAM, DEPARTMENT OF CAND MANAGEMENT OFFICE OF THE A TÈRE NSTRUMENT, NUMBER Tin Canalus TYPE OF INSTRUMENT THIS INSTRUMENT WAS FILED FOR RECORD ON 1 84___, AT____ DAY OF JANUARY. AND DULY RECORDED IN BOOK _____ AT PAGE RECORDING FEE \$ DE OFFICIO .___VOUCHER_NO.____ (1) TEMPORARY INDEX (LAND) VOL 1 missil (2) NUMERICAL INDEX URBAN SUB (3) ALPHABETICAL GRANTOR (LA BOR (MISC)______(MISC)______(MISC)______ ·· · · · · MARGINAL MOLATION C.T.A. G.C. NO_ ():() (5) C.C. NO (6) ISSUANCE OF C.T. NO. (4)(4)時 (7) CANCELLATION OF C.T. NOLINE G.C. NO_____G.C. NO_____ (二)(()) (8) COMPLETED DOCUMENT PROPERTY, FILED BY_____ (9) CHANGES PROPERTY LISTING TAILY SALES DATA NO_____ ())()) REMARKS: 344220

änsträmens virs filsd för racord. District AUG 101 duly records in) COURT OF GUAM , Recording CoDE OF cut co ELLITORY OF GUAM Deputy Recorde THE GOVERNMENT OF GULL. Plair CIVIL CASE NO 4,966.20 SQUARE METERS OF MORE OR LESS, SITUATED IN DECLARATION OF TAKING GUAM, and TOMAS SANTOS TAN ET AL, and UNICIONN OWNERS Defer WHEREAS, pursuant the Act of Congress approved November 4, 1963 (Public Law 88-170), the Act of Congress approved June 28, 1965 (Public Law 89-52), Section 2001 of the Civil Code of Guam, and the Act of the Guam Legislature approved March 9, 1965 (Public Lay the above entitled condemnation processing was instituted; NOW, THEREFORE, I scent to the provisions of Public 20 8-14 of the Guam Legislature, Trochereby make and cause to be filled this Declaration of Taking and virtue of the authority thereof do hereby state that title in fee single absolute to 4,966.20 square maters of land, more or less, in the provide the Agana, more particularly described in Exhibit A attached to and made a part hereof, are taken for the use and benefit of the Government of Guam. The lands so taken are delineated on Land Management Sketch No. 1106, attached Mereto ・服命 hercef es The use for which the omic develor aesther i multipl - fimel

that the sum of money estimated by me to And I hereby stat be just compensation for the ands hereby taken is One Hundred Winety-Eight Thousand Seven Hundred and Sixty-One (\$198,761.00), which amount is herewith deposition the Registry of the District Cour of Guam for the use and be of the persons entitled there to whose names so far as now then are set out in Schedule A, attac to and made a part of this declaration. that the ultimate award for the taking I am of the opini of these lands will be with the limits prescribed by law. IN WITNESS WHERE OF have signed this Declaration of Faking in the City of Agana, this day of August 1973 🖞 June -ATTEST: Kunto Inayl r nereby certify, that the an instrument is a true copy of the critical on file in my office ATTEST: Edward L. G. Asuch District Coupy of Guam) Turritory of Guam

•1	·				
		BLOCK	, NEW AGANA		
				-	
	5	DLD IOT	ITEN LOT	•	SOL AE DERS
		100-1	3-4		74.94
	~	101-	2-4		101 1131
		102	2-4		
		104-1			
		107	3. 1-2	•	
	¢.	105-1	1		
7		169-1	1.		94,00,0
a a	. -	110-1	1	•	2192-00/01
9	•	112-1	1	· .	20. CO
20 6		127-1	18-19		8.00
11	· · · · ·	123-1	19		
12	נ	.30-1	20		711.00
13	1	.31-1	22-23		18.00
14	נ	32-1	23 .		
). 15	1	33-1	23-24		22100
¹² (15	1	34-1	.25	1.2.451 	21.00
a - 27	1	37 7	22-23	•	152.73
. 1.9	. 1:	33	20-21	يند تيم خاصم رو	161
4 to 29	·. 14	±1	18-19	i i	
20		2	. 17-18		
μ • 21	· 14	3-1	· 、 、	•	115. CO
20	24	9-1	16-17	9 19 1	- 92,00 ()
	. 15	0	2.5-1.ș.	a Maria	- 155.115
. 24	.15		14-15	· · ·	112.32
25	15	2	13-14 *	•. '	145.90
26	15:		12-13		95.62
P 27	15.		11-12-21		
	155		11-21-22		622653
- ⁻	161		23-24		
	16./		21-22		
<mark>1</mark> ,	164		20-21	•	19735
	165		12-13-20-21	في ا	
			· · ·		
)¢				ء. مير 2 مرا	
		* 1**** * ****	•	• ku	CARTER ALSO AND THE STATE



OLD NEW OST FIBLE SQ. METERS LOI LOI OST FIBLE SQ. METERS 100-1 3-4 Tomas Sau Ost Tanaka 74.00	TSTINTEO COMPENSATION \$ 2.060.00 4.016.00
OLD NEW OSTEREBLE SQ. METERS LOI LOT OT AFEA	COMPENSALION \$ 2,960.00
LOI LOT AVEA	COMPENSALION \$ 2,960.00
. 100-1 3-4 Tomas San 05 Tanaka 74.00	a sugar
1 20 20 20 20 20 20 20 20 20 20 20 20 20	4,046,00
101- 3-4 Segundo e Apuon 101.15 Eufracia goon Adarle	
Jossi a Jossi a Denurcy	1 (1) (1) (1) (1) (1) (1) (1) (1) (1) (1) (1) (1)
Jesus 7 Tanpon Isabel Tanpo Caste: Martin Tanpo Basila	
102 3-4 Rita M Rita 86.35	For the solution
104-1 2 Ana C. Strangoustin 69.00 Jesus Alexandr	27.7 60 ,00
₩1	
	43.732.70D
103-1 1 Vicente Mangco Concepcion 81.00	13/240700
109-1 1 Vicent Concepcion 94.00	BURGOTOO
110-1 1 Ermete Periodi H.O. 32.00	1,280100
112-1 1 Jesus Carrievara 20.00 Ana C. Guidara	NU SOCTOO
127-1 18-19 Ignacion 8.00	》 注:19320-000
129-1 19 Antonip Lesongco 2.00	
130-1 20 Pedro Line Gamacho H.O 11.00-	
131-1 22-23 Hongsrup Typerto C. Flores 13.00 4 4	
132-1 23 Paul M	
Rosa B	
133-1 23-24 Vicente 9, alan Atoigue 22.00	90
134-1 25 Joaquin Guuz 21.00	
137 22-23 Agustinu Taguana 152.73 Ramona Aguana	6 10 51 00
138 20-21 Tomas J. Pores 161.74 Elizabeth T. Flores	6.470.00
141 19-19 Jesus Con Auguna178.40	
142 17-18 Juan Mend Leon 115.59	4 624 00
143-1 , 17 Posa T 116 As 115.00	
149-1 16-17 Vicenteller reagua Fogerang 98.00	3,920,60
150 15-16 Francisco Royes 165.16	6, 606, 00
	autination
14-15 Melchoird adurtines 112.32	A Robert
13-14 Melchoirt, Martinez 135.90	5,83240
4 # 12-13 Antonia Punjola Agaon (5.42	3.017.03

			•		
154	11-12-21	Ignacia, de Jose Arganiju Rosari, koves	s Cubrera	121.44	41853300
		Rosari	s Crisostomo	1	
		Naria Reveauc Ignacio Asist	Suerrero La Reyes	•	
		Ignació a st Josefa neves Josev	Pablo	ł	
		Joaquin, oye Jesus are ra Maria Bor ra	Reyes		
		Maria Hor. 7 1 Juana 1944 - 1940	leno Nichocho		
n.		_ Juana Roy 200 Nicoleon reve	s Acosta	• .	
1		Barcille, C. Francilce, D.	es aguon Reyes		
1		Ana Rep. 55 Rosalfar 11	ez Boyle		
	,		I. Contraction of the second se		
155	11-21-22	Vicentein Pr	rez	62.60	2.904.00
161	23-24	Maria oris le	rja '	139,46	5,518.00
163	21-22	Vicente Mina	rez	17:.22	169.00
164	20-21	Pecro Ducias (Camacho	187.54	
165	12-13-20-21	Tomas Sarros 1	•		
· ·				55 44	1. 378 8 00
166	13-14-19-20	Melchold Artha	irtinez	319.60	12.784.00
167	17-18	Pilar P. Kak		116.34	654,00
169	17	Juan Marin Usan	Mesa H.O.	60.52	2 421.00
169-	17	Mrs. With ord	- an-	, 6272	
170-1	17	Juan Megnapi	busan H.O.	22.00	
178-1		Vicentain fibu			
		Rufina Marchus	an Aguino	L3-Q0 (K)	Pro top
179-1	17	Felicidad System	s Aquon	16.00	
274-1	15-16				
• N.		Jose S. S. Mic	colas	, <u>117, 0</u> 9	
310-1	14	Pilar Gillard	le b int. 🐡	105.00'	
		Felix V	3 int.		A data a data data data data data data d
311-1-1				74. · A.I	
311-1-1	13-14	Pilar Cruinard Felix Vin Ivo	e	31.00	1,2,0,00 * 2
		Felix V. Findovo Finton Pharan J	r.	•) ·	
311-2	13-14	Melchoi: Mtin	22 . 1	91.00	3,54D.00
312-1	11 -12- 13	Isabelina sias Rosa Tarsauti Qu Joaquin Qu Tars	•	162.00	
· •		Rosa Tarsa Un OL	lichacho	*	
	•	Jose Ogb Dalaagu	16 (J		an a
		Jose Ogb Wisagu Maria Talentue B Jesus Groffalsag	ilas ue		和他们的。因素简称是1 1.111-00-10-10-10-10-10-10-10-10-10-10-10-
	-	Juan Ogo Sagu	0		
	-	Juan Och Sagu Danasla Car Rasm Francisco Signa	ubsen 1Sägue		
5±3- 1	11	boloreste usias	Long Curry		
				122.00	BOD OF
	10	George and Muna		1580 M	
.1 (f	õ	Margario, Anne	ovente	174.91	
the .	7+8	Orogan, Allandar	n	23/5.66	
			Ream	and the second	
and the second	-			, ,	MULTINE S
z		和整即調測的	- 1	a 📲 👘 🖓 🖓	



TWELFTH GHAM LEGISLATURE 3/ 1974 (SECOND) Regular Session

£,

Ð

CERTIFICATION OF PASSAGE OF AN ACT TO THE GOVERNOR

This is to certify that Bill No. 377, "An Act to add Section 1238.1 to the Code of Civil Procedure to provide for the reversion of lands taken under eminent domain actions when the government shall fail to use the lands for a public use", was on the 8th day of February, 1974, duly and regularly passed.

T. RAMINEZ Speaker ۰. ATTESTED: G. M. BAMBA Legislative Secretary This Act was received by the Governor this 1500 day of tchubry, 1974 at 3:35 o'clock .M. KEITH L. ANDREWS Attorney General of Guam APPROVED: CARLOS G AMACHO Governor of Gyam DATED: FEB 2 2 197-1 q


ļ	,
	• TWELFTH GUAN LEGISLATURE 1973 (FIRST) Regular Session
ļ	Bill No. 377 Substitute Bill by
	Committee on Judiciary
1	Introduced by J. F. Ada
	V. D. Ada P. M. Calvo
	A. M. Palomo J. N. Rivera
	G. R. Salas A. C. Ysrael
	AN ACT TO ADD SECTION 1238.1 TO THE CODE OF CIVIL PEOCEDURE TO PROVIDE FOR THE REVERSION OF LANDS TAKEN UNDER EMINENT DOMAIN ACTIONS WHEN THE GOVERNMENT SHALL FAIL TO USE THE LANDS FOR A PUBLIC USE.
ı	BE IT ENACTED BY THE PEOPLE OF THE TERRITORY OF GUAM:
2	Section 1. A new Section 1238.1 is hereby added to the
3	Code of Civil Procedure to read as follows:
4	"Section 1238.1 Reversion for failure to make
5	public use. Subsequent to any taking of private lands
6	by condemnation, the government shall be allowed a period
7	of five (5) years to proceed with the public use it has
8.9	declared to be the reason for condemning the property,
9	or an alternative public use should it become necessary
10	due to a compelling public interest. Upon a failure of the
11	government to so proceed with the specified or alternative
.2	use, the former land owner shall have a right to petition
.3	the Superior Court for an order to set aside the taking.
4	Upon a finding that the sovernment has not so proceeded
5	with the specified or alternative use, the Superior Court
6	shall set aside the taking and revest full title to the
7 i	property in the former owner, his heirs, successors or
8	- assigns upon the refund to the government of any compen-
9	sation paid for the property "
o 🎚	Section 2. This Act shall only take effect, as to
1	condemnation of land on and after the effective date of this
2	Act and as to cases where the five year period elapses after
3	the effective date of this Act.

District Court of G Agana, Guam Guam AUG 1 0 1973 IN THE DISTRICT COURT OF GUAM TERRITORY OF GUAM CLERK THE GOVERNMENT OF GUAM, Plaintiff, CIVIL CASE NO vs. 4,966.20 SQUARE METERS OF LAND MORE OR LESS, SITUATED IN AGANA, GUAM, and TOMAS SANTOS TANAKA, ET AL., and UNKNOWN OWNERS. NOTICE OF CONDEMNATION Defendants. TO: THE DEFENDANTS NAMED IN SCHEDULE A. ATTACHED TO AND MADE A PART HEREOF, and all other persons unknown

claiming any estate, right, title or lien in, to, or upon the real property hereinafter described, or any part thereof, and to all to whom it 1. may concern: You are hereby notified that a Complaint in Condemnation and a Declaration of Taking have heretofore been filed in the office of the Clerk of the District Court of Guam, in Agana, Guam, for the taking of title in fee to the lands described in Exhibit A, and delineated on Exhibit B, attached to and made a part of the Complaint filed herein, for public use for promotion of the economic development of Guam, particularly the economic, aesthetic, and community development of Agana, the capital city of Guam, by consolidating and making usable, lots in Agana presently in multiple and fractional ownerships_

The authority for the taking is the Act of Congress approved November 4, 1963 (Public Law 88-170), the Act of Congress approved June 28, 1965 (Public Law 89-52), Section 1001 of the Civil Code of Guam, and the Act of the Guam Legislature approved March 9, 1965 (Public Law 8-14).

You are further notified that if you desire to present any objection or defense to the taking of your property you are



required to serve your answer on the plaintiff's attorney at the address herein designated within twenty (20) days after the date of service for this notice upon you.

Your answer shall identify the property in which you claim to have an interest, state the nature and extent of the interest you claim, and state all of your objections and defenses to the taking of your property. All defenses and objections not so presented are waived. And in case of your failure so to answer the complaint, judgment of condemnation of that part of the abovedescribed property in which you have or claim an interest will be rendered.

But without answering, you may serve on the plaintiff's attorney a notice of appearance designating the property in which you claim to be interested. Thereafter you will receive notice of all proceedings affecting it. At the trial of the issue of just compensation, whether or not you have previously appeared or answered, you may present evidence as to the amount of the compensation to be paid for your property, and you may share in the distribution of the award.

KEITH L. ANDREWS

·f ·

Attorney Ceneral

RICHARD T. WHITLEY Assistant Attorney General

Attorneys for Plaintiff the Government of Guam

DATED:

	•	a wa wa ingi a sa s	•		Рала. 1.
	Harry American	Lank #24			and the second
	<u>Hor Aganz</u> 01.4	han a ha h	New L	ocution	Aron
	Lat. Nas	Regard Omar		Lata	Ba No
о 1	100	Venuel Anuncion Blas	24	3, 4	74.00
	101	Juan Crus Aguon	24	3, 4	101.10
Sant	1.02	Francisco Hivora Unpingeo	24	314	* E6.8
	103	Juan Pablo Lizana, ho.	24	<u>,</u> '3	92.00
	104	Francisco Gunataotao	500	Block 25	
• . · · ·	105	Felix Areco Cruz	2/.	2	69.00
	106	Jose Pangelinan Lujan	24	2, 3	113.1
	107	Juan Rayes Chargualar, ho.	24	ì , 2	343.30
	108	Vicente Taijite Undbangeo	24.	1	81.00
	109	Vicente Taljite Unchangeo	24	1	94.00
	110 ,	Ernete Pallacani, ho.	24	1	32.00
	111/	Jose Huna Flores	24	¥.,	29.00
	112	Jose Nuna Cunzcho, bo.	24	1	20,00
	127	Juan Crus Aguon	24	13, 19	8.00
	128	Aptonio Kuna Losvagoo	24	19	2.00
	129	Maria Garcim Garrido, ho.	24	21.	Loss t Loss t
	130	Pedro Camadio Lujan	· 24	21, 22	11.00
	131	Ricardo Camacho Flores	24	22, 23	18.00
	132	Juan Mondiole Copeda	24	23	16.00
	133	Vicento Untelen Atolgue	24	23 + 24	22,00
	134	Joaquin Gaerrero Cras	24	24, 25	21.00
ł	135-1	Government of Guum	24	25	54.14
1 . /	35	Eduardo Torres Calvo	2/	21, 25	143.55
	.36	Juan Fondiols Copads	24	23,124	180,90
1	37	Ramona Tenorio Laguana	24	22, 23	152.73
1	38	Rita Flores Sekai	24	21, 22	161.7/
	39	Adriano Maria Cristobal	24	21	. 210.00
1	40	Adriano Varia Cristobal	24	19, 20	150.00
1 23 2	.41	Jesus Cruz Aguon	24	18, 19	176.49
. 1	42	Juan Mondiole Loon	2/.	17, 18	115.59
ŧ	43	JOBUS PARCUAL RAYOF	21		115.00
	49	Viomito Charsagud Fojerang	24	16, 17	98.00

nere en la menere en la cara a que en esta d'a meneren a sense fue a menere de la sense de la sense a parte can

5.80		1	•	Sector Apple a sec	and the state of the second
· · · · ·	an ago con ago can Tanang con				Pape 2
· · · · ·	vit More former	· · · · · · · · · · · · · · · · · · ·		E.	BLCat-ma
÷		a. Mook #24	Tom T	ocation	Area
-	Old Lot. No.	Record Omer	Plock		So. Hoters
	150	Maria Cabo Reyes	24,	15 16,27,18	165.16
ج ب	151	Vicente Penito Martines Pengelinan	24	22, 25	112,32
	4 52	Vicente B. Martinez	24	13, 14	145.90
•	√ <u>1</u> 53	Antonio Nendiola Syuon, HO	24	12, 13	95.42
•	154	Francisco Laguana Reyes, ho.	24	11,12,21	121.44
,	1.55	Viconte Martines Peres	24	11,21,22	62,60
	1,56	Guadalups Leon Guerrero Duenas	24	10,11,22,23	209,54
•	157	Paterno Kanibusan Cruz	24	9, 10,23	245,99.4
	158	Dolores Rios Mess, ho.	24	8,9,23,24,25	515.49
<u>(</u>	159	Tomus Anderson Calvo, ho.	24	3,4,7,8,25	557.62
(1260	Juan Leon Guerroro Concepcion	24	2,3,25	110,00
	261	Rits de Leon Cuerrero Concepcio	m 24	23. 24	139.46
•	V162	Velix Santos Sentos, ho.	24	22, 23	132,50
	163	Vicente Martines Peres	24	21, 22	179,22
• *	164	Pedro Dúenas Camacho	24	2), 21	187.54
114	165	Towas Eantos Tanaka	24	12,13,20,21	95.44
	166	Vicento B. Martines	24	13,14,18,19,20	319.60
	,167	Kanusl Ada	24	17,18	116.34
N	168	Juan Manibusan Mesa, he.	- 24	17	60.52
ب من	169	Juan Flores Camacho, ho.	24	17	62.72
	170	Juan Mesa Hunibusan, ho.	-24	17	22,00
	177	Juan Unpingco Aguon	24	17	Less then]
• .	178	Vicenta Monibusan Aquino and Ru- fina Monibusan Aquino	24	24	13.00
r	. 79	Felicidad Toves Crus	-24	27, 15	16.00
	273	Ignacio Tenorio Duenas	24	16	141.00
	194 274	Guillermo Sablan Diaz, ho.	24	15, 16	117.00
	310	Antonéo Bonifacio Celve and Rufina de Torres Martinez	24	14	106.00 V
•	311-1	Antonio B. Celvo	24.	13, 14	31.00
1	311	Jose Laguana Aguon, ho.	24	13, 14	91.00
*	312	Joaquin Cruz Isisague, ho.	24	11,12,13	162,00
•	313	Doloros Iglesias Leon Guerrero	24	10, 11	155.00 /

The second state of the second

and and an and a second and and and and an and an and an and an and a second and a second in a

nesennen sjoe S	•	5	·· ·		n ter orden syndrometry en en en en en er generationet in ter
	•	· · · ·	• •		Paro 3
аран. По р	Non Agana.	Dlook (24 (Contid)			•
	Old Lot No.	Becord Oncer		Location . Lots	Area Sa. Votara
	314	Juan Luna	. 24	9, 10	158,38
Ç.,	915	Jose Mese Mona	24	8, 9	174.91
X	316	Cregorio Perez	24.	7, 8	235.66
	317	Jesus P. Crisostomo	24	5,6,7	170.54
	319	Jesus C. Borja	24	· 6	1,00
	320	Antonio Blas Blas, ho.	24	6	8,00
· -	322	Josefa and Ana Pereira Orisostomo	24	6 & Outsi ĉe	17.00 102.00
. ,	323	Towas Manual Pangelinan	24	6	4.00
$\langle \cdot \rangle$	944	Ramon Manalisay Sablan	24 25	5,6 16, 17	73.00 307.00
	845.	Rosa Blas Blas, ho.	- 24	5,6	187.01

به تشكره شاهدها

. Y

